

INSTITUTIONAL MASTER PLAN & MAJOR SITE PLAN SUBMISSION NEIGHBORHOOD MEETING

DEPARTMENT OF CONSTRUCTION & PLANNING

OUR MISSION STATEMENT

Enjoy, Inspire, Educate, Act

"We inspire our guests to join us in being advocates for wildlife and conserving the natural world by providing, awe-inspiring, and education experiences. By joining us, others help build a movement that cares for animals and values wildlife's shared place in our world."



PURPOSE OF THIS MEETING

- Amend and Restate the Toledo Zoo's Institutional Master Plan
 - Review fourteen (14) potential projects
 - Rezone properties on Spencer Street and Amherst Drive to Institutional Campus (IC)
- Major Site Plan Submission
 - Construct a parking lot on the Jennison Wright,
 Gorney and South Mart properties



WHAT WAS PREVIOUSLY SUBMITTED?

Institutional Campus Plan Submission 2006

- Broadway Parking Lot (Not Completed)
- Broadway Bus Drop-Aquarium Service Drive (Not Completed)
- Aquarium/Education Center (Completed)
- Children's Zone (Completed)
- Pachyderm Expansion (Completed)
- North Visitor Parking Expansion (Completed)
- Administrative Village (Not Completed)
- Spencer Street Employee Parking Lot (Completed)



WHAT OTHER PROJECTS HAVE BEEN COMPLETED?

- Submitted to and approved by Plan Commission
 - Wind Turbines Addition (2006)
 - Solar Walkway (2009)
 - Sturgeon Facility (2014)
 - Aerial Course, Giraffe Feeding Deck, Nairobi Pavilion (2015)
 - Off Exhibit Animal Management Facility (2015)
 - New Education Center (2017)
 - Temp Bio Secure (2017)
 - Greenhouse Addition at Museum (2017)
 - New Greenhouse at Warehouse (2021)



EXISTING ZOO CAMPUS





INSTITUTIONAL MASTER PLAN

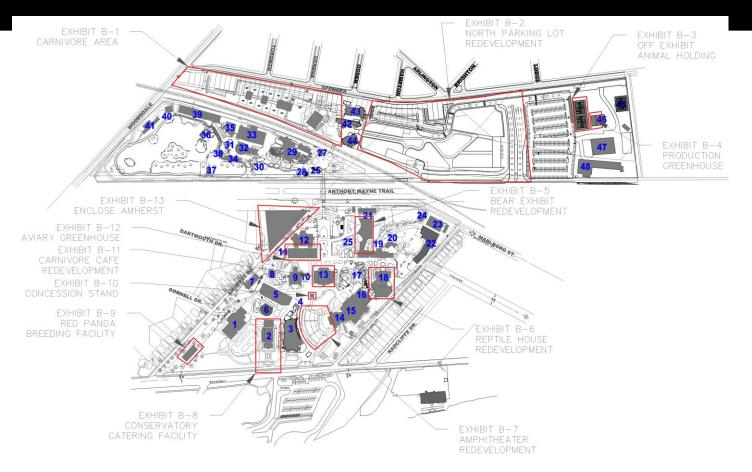


EXHIBIT NOT SHOWN ON MAP EXHIBIT B-14 - MERCHANDISE HUTS (VARIES LOCATIONS)



EXHIBIT B-1 CARNIVORE EXHIBIT SITE LAYOUT





EXHIBIT B-1A CARNIVORE EXHIBIT RENDERINGS





EXHIBIT B-2 NORTH PARKING LOT REDEVELOPMENT

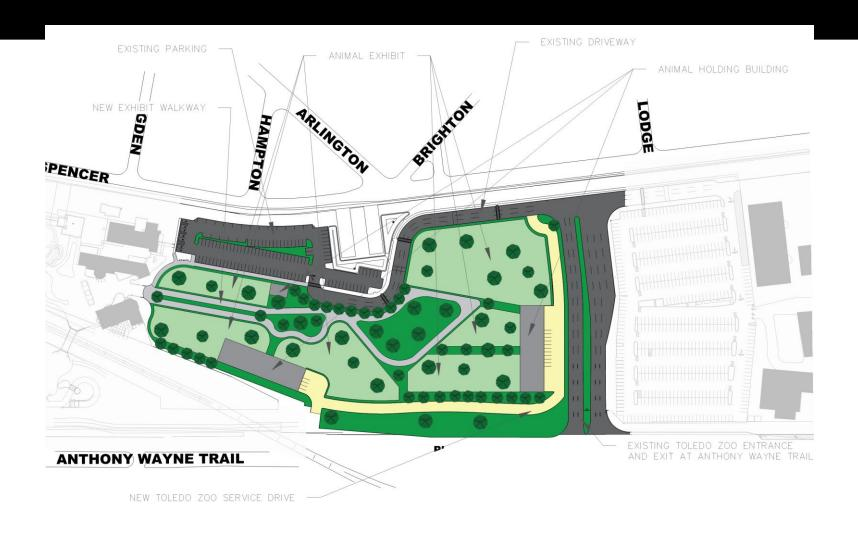




EXHIBIT B-3 OFF EXHIBIT ANIMAL HOLDING





EXHIBIT B-4 PRODUCTION GREENHOUSE

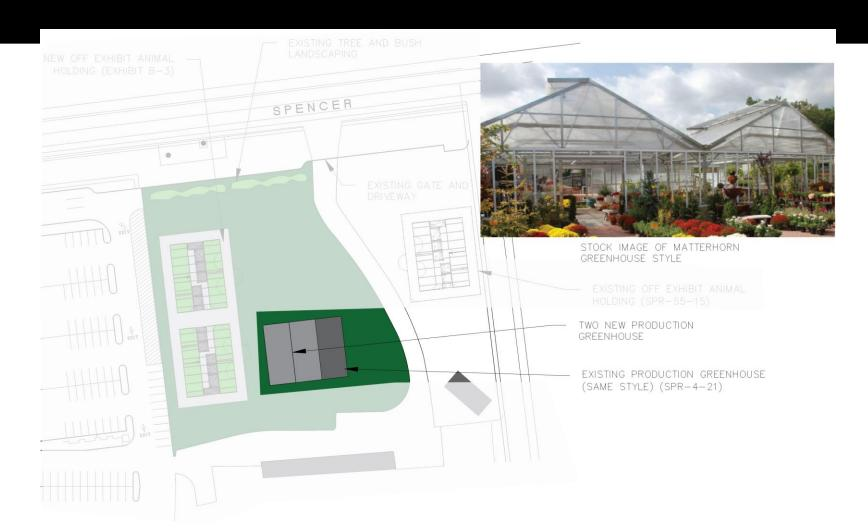




EXHIBIT B-5 BEAR EXHIBIT REDEVELOPMENT



OUTDOOR VIEWING






EXHIBIT B-5 BEAR EXHIBIT REDEVELOPMENT RENDERINGS

TRAINING WALL









EXHIBIT B-6 REPTILE HOUSE REDEVELOPMENT





EXHIBIT B-7 AMPHITHEATER REDEVELOPMENT





EXHIBIT B-8 CONSERVATORY CATERING FACILITY

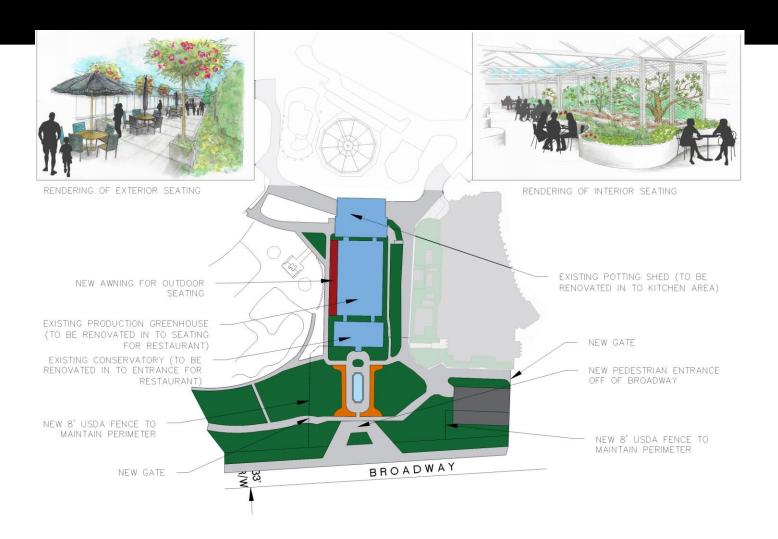




EXHIBIT B-9 RED PANDA BREEDING FACILITY





EXHIBIT B-10 CONCESSION STAND





EXHIBIT B-11 CARNIVORE CAFÉ REDEVELOPMENT





EXHIBIT B-12 AVIARY GREENHOUSE



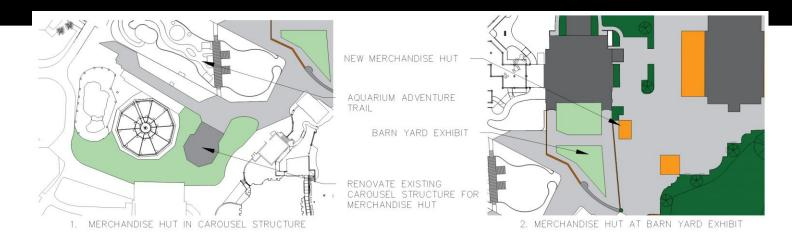


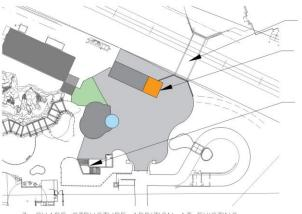
EXHIBIT B-13 ENCLOSE AMHERST





EXHIBIT B-14 MERCHANDISE HUTS





3. SHADE STRUCTURE ADDITION AT EXISTING MERCHANDISE STRUCTURE

EXISTING TOLEDO ZOO TUNNEL UNDER RAILROAD

NEW SHADE STRUCTURE OFF OF EXISTING MERCHANDISE STRUCTURE

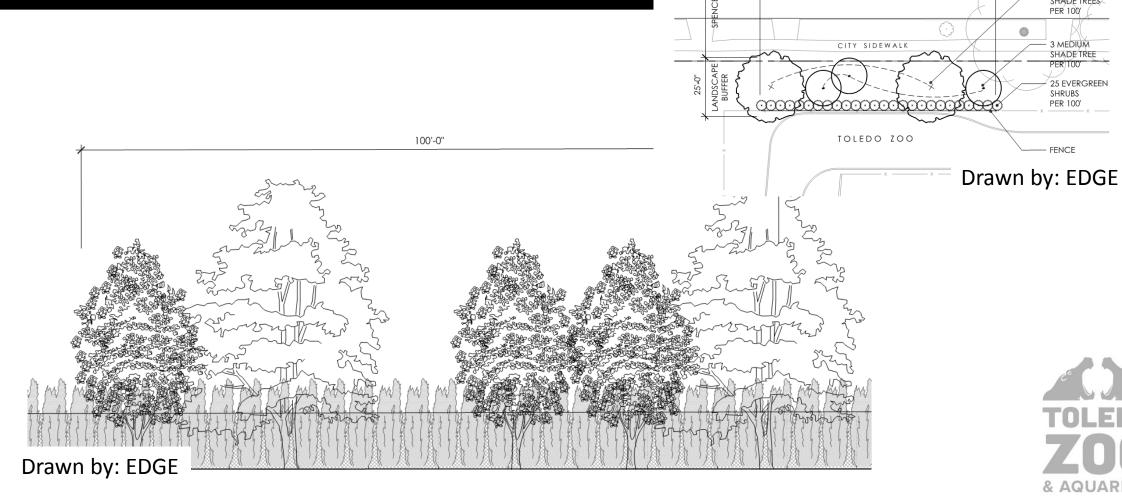
EXISTING TUNNEL ENTRANCE UNDER ANTHONY WAYNE TRAIL

OTES

- 1. CAROUSEL STRUCTURE
- 1.1. CLOSE IN STRUCTURE WITH WIND SCREENS
- 2. BARN YARD
- 2.1. NEW BARN STYLE STRUCTURE TO HOLD MERCHANDISE. OPEN AIR STRUCTURE
- 3. SHADE STRUCTURE
- 3.1. ATTACH SHADE STRUCTURE TO EXISTING BUILDING



LANDSCAPE BUFFERING





2 LARGE SHADE TREES PER 100'

25 EVERGREEN SHRUBS PER 100'

FENCE

100'-0"

SPENCER STREET

IMPORTANT DATES

- Submission to Plan Commission
 - o April 26, 2021
- Plan Commission Public Hearing
 - June 10, 2021 at 2 PM
- City Council Hearing Date
 - July 14, 2021 at 4 PM

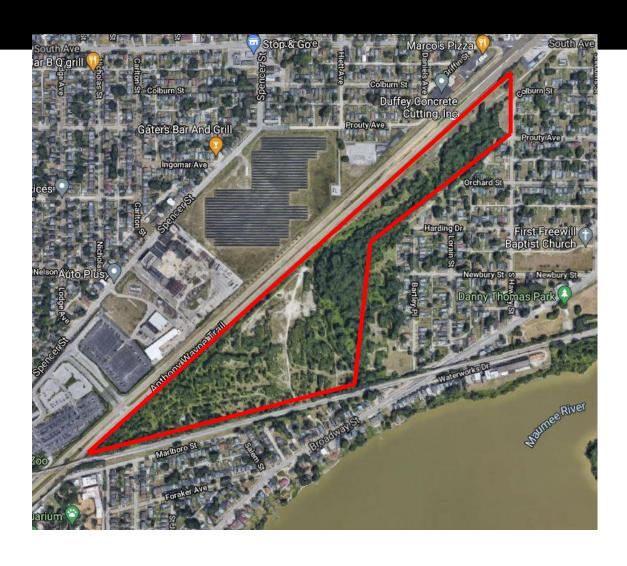


MAJOR SITE PLAN SUBMISSION

- Construct an over 2000 space parking lot on the Jennison Wright, Gorney and South Mart Properties
 - Project to include remediating the Jennison Wright property




PARKING LOT LOCATION





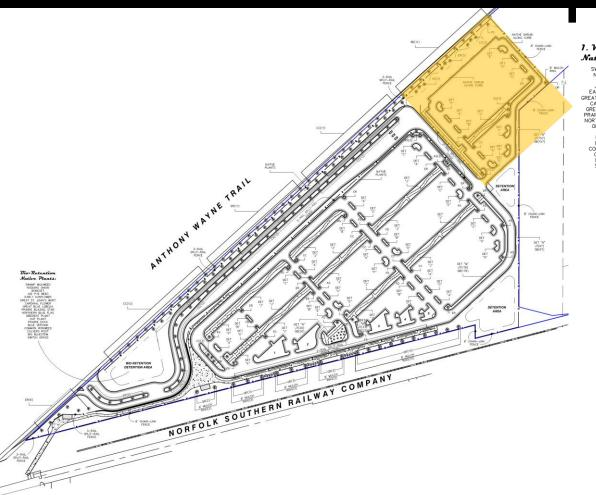
PARKING LOT DRAWINGS AND DETAILS







PARKING LOT PLANTING DETAILS



EDUCATIONAL EXHIBITS 1 -5

1. Wet Prairie Native Plants:

SWAMP MILKWEED
NODDING ONION
BONESET
JOE PYE WEED
EARLY SUNFLOWER
GRARLY SUNFLOWER
GRARLY SUNFLOWER
GRAPH SUNFLOWER
FRAINE SLAZING STAR
NORTHERN BLUE FLAG
OBEDIENT PLANT
CUP PLANT
PRAINE DOCK
BULE VERVAN
GLUE V

2. Prairic Native Plants:

BIG BLUESTEM INDIAN GRASS ECHINACEA EARLY SUNFLOWER WILD BEFCAMOT STIFF GOLDENROO MOUTTAIN MINT NEW ENGLAND ASSIE BLACK EVE SUSAN GRAY-HEADED CONEFLOWER FOXCLOVE BEARDTONOUS COMMON MILKWEED SULLIVARITS MILKWEED SULLIVARITS MILKWEED

3. Woodland Edge Native Plants:

TALL COREOPSIS
TALL THINBELEWED SOLOMONS SEAL
HARTY MOUNTAIN MINT
BLACK EYE SUSAN
CONCLOVE BEARTONOUL
SWEET JOE PYE WEED
SWEET JOE PYE WEED
CULVERS ROOT
GOLDEN ALEXANDER
EARLY SUNHELOWER
TALL BELLELOWER
SWITCHORASS
POKE MILKWEED
PRARIE LILLY
BL

4. Sand Dune Native Plants:

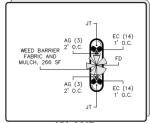
LITTLE BLUESTEM
PRAIRE DREPOSED
TALL CORECOSIS
TALL CORECOSIS
BLUE LUPINE
BLUE LUPINE
PRICKLY PEAR CACTUS (OPUNTA HUMIFUSA)
SOLOMON'S SEAL
CREAM CENTIAN
HAIRY WOOD MINT
PURPLE GIANT HYSSOP
SAND OHERRY
BIG BLUESTEM
SWITCH CRASS
SWITCH CRASS
BUTTERFLY MILKWEED
WHORLED MILKWEED
LANCE—LEAF CORECOPISIS

5. Great Lakes Shore Habitat Native Plants:

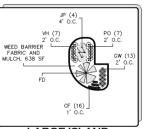
SULLIVANT'S MILKWEED SWAMP MILKWEED STARRY SOLOMONS PLUME SOLOMONS SEAL CANADA COLUMBINE BIG BLUESTEM INDIAN GRASS WILD STRAMBERRY SHRUBBY CINQUEFOIL BOTTLE GENTIAN PRAIRIE DOCK



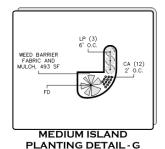
PARKING LOT PLANTING DETAILS CONT.







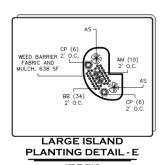
LARGE ISLAND PLANTING DETAIL - D NOT TO SCALE

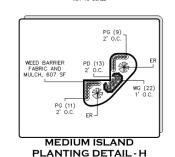


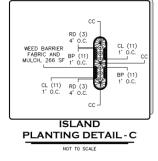
NOT TO SCALE

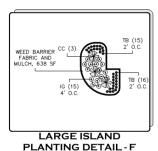
2' O.C. WEED BARRIER FABRIC AND MULCH, 266 SF LB (5) **ISLAND**

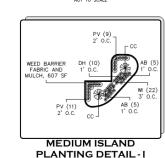
PLANTING DETAIL - B

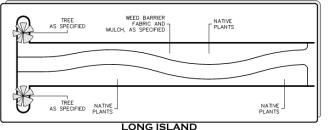




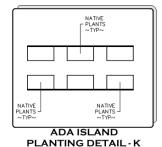




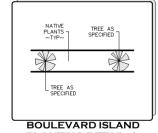




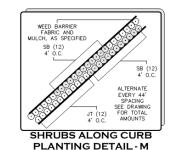
PLANTING DETAIL-J

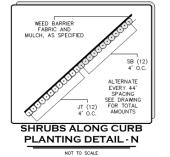






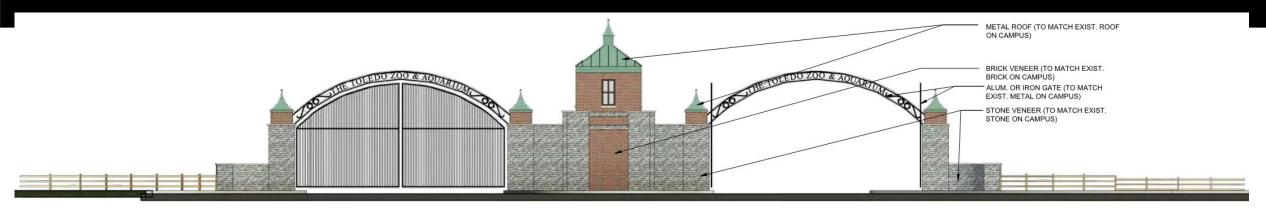
PLANTING DETAIL - L NOT TO SCALE







PARKING LOT FRONT ENTRY RENDERINGS

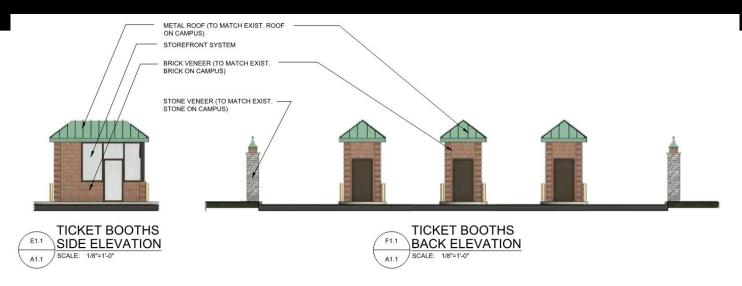








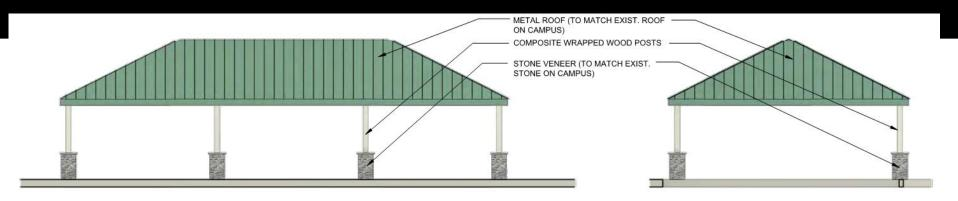
PARKING LOTTICKET BOOTHS RENDERINGS







PARKING LOT PAVILION RENDERINGS











IMPORTANT DATES

- Submission to Plan Commission
 - o March 29, 2021
- Plan Commission Public Hearing
 - May 13, 2021 at 2 PM



QUESTIONS?

